

### **Cambridge International Examinations**

Cambridge International General Certificate of Secondary Education

**GEOGRAPHY** 0460/12

Paper 1 May/June 2014

**INSERT** 

1 hour 45 minutes

### **READ THESE INSTRUCTIONS FIRST**

This Insert contains Photographs A, B and C for Question 2 and Photograph D for Question 4.


The Insert is **not** required by the Examiner.




The syllabus is approved for use in England, Wales and Northern Ireland as a Cambridge International Level 1/Level 2 Certificate.


This document consists of **5** printed pages and **3** blank pages.











6

# **BLANK PAGE**

7

# **BLANK PAGE**

8

### **BLANK PAGE**

#### Copyright Acknowledgements:

Photograph	is A-D	S Sibley © UCLES.
Question 1	Fig. 2	© http://www.biologicaldiversity.org/campaigns/overpopulation/extinction_and_population_graph.html
Question 2	Fig. 3	© http://www.geographylwc.org.uk/GCSE/igcse/Settlement/sethierarchy.html
Question 3	Fig. 4	Adapted from: © The Times; 20 July 2006.
Question 6	Fig. 9	© http://www.commodityandderivativeadv.com/andyftp/Coffee_20110331_rjo.pdf
Question 6	Fig. 10	© http://www.spectrumcommodities.com/education/commodity/kc.html

Permission to reproduce items where third-party owned material protected by copyright is included has been sought and cleared where possible. Every reasonable effort has been made by the publisher (UCLES) to trace copyright holders, but if any items requiring clearance have unwittingly been included, the publisher will be pleased to make amends at the earliest possible opportunity.

Cambridge International Examinations is part of the Cambridge Assessment Group. Cambridge Assessment is the brand name of University of Cambridge Local Examinations Syndicate (UCLES), which is itself a department of the University of Cambridge.